











# SINGLE PLANNING GROUP MEETING #1

June 16, 2016 Gothenburg, NE

#### **AGENDA**

#### A. Introductions

#### B. Why Are We Here?

- Statutory Authority
- Current Basin-wide Plan
  - Development
  - Content
- o Basin-wide Plan IMP Relationship
  - How it relates to individual NDRs

#### C. Process Plan

- Public Participation Plan
- Roles & Expectations
- Administration
- Decision-Making

#### D. Next Steps

#	Stakeholder Group
5	NRD Boards
8	Public Power & Irrigation
5	Surface & Groundwater
7	Municipalities
3	Agriculture
1	Environment & Wildlife
2	Financial



#### **SURVEY SUMMARY**

Why do you want to serve as a stakeholder in the Basin-wide planning process?	What are your expectations of your role?	
<ul> <li>To represent interests for water related to their area.</li> <li>Water is an important resource for the world.</li> <li>Previous experience as a stakeholder for Plans in Nebraska.</li> <li>16/17 Responded</li> </ul>	<ul> <li>To become aware of other stakeholder needs.</li> <li>Provide input throughout the planning process.</li> <li>Gain insight on the future of Nebraska water.</li> </ul>	
What would a successful plan accomplish?		

- It would protect water for the future.
- Maintain or protect water uses today.
- Create a long-lasting strategic plan.
- It would accomplish consensus among all stakeholders.

#### 14/17 Responded

# B. WHY ARE WE HERE?



WATER TODAY. WATER TOMORROW.

Providing the sound science and support for managing Nebraska's most precious resource.

## **Upper Platte Basin-Wide Plan**

Jennifer J. Schellpeper, IWM Division Head, NeDNR Nebraska Department of Natural Resources

### **Outline**

#### **Upper Platte Basin-Wide Plan**

#### **Statutory Authority**

(How did we get here?)

#### **Current Basin-Wide Plan**

(What has been done?)

Basin-Wide Plan & IMPs

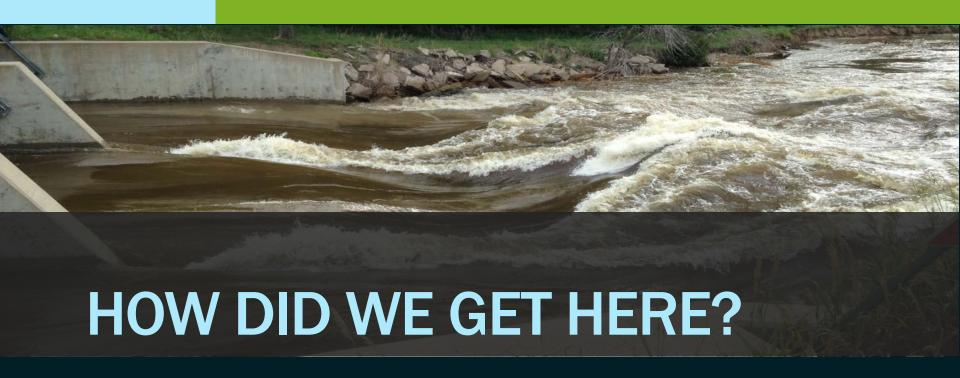
Discussion



## Acronyms

- ▶BWP = Basin-Wide Plan
- ►IMP = Integrated Management Plan
- ➤ NeDNR = Nebraska Department of Natural Resources
- ➤ NRD = Natural Resources District
  - - CPNRD = Central Platte NRD
    - NPNRD = North Platte NRD
    - SPNRD = South Platte NRD
    - TBNRD = Tri-Basin NRD
    - TPNRD = Twin Platte NRD






Statutory authority



➤ New Nebraska State Law

Legislative Bill 962 passed in 2004

GroundwaterManagement and Protection Act





## Platte Overappropriated Area Basin-Wide Plan Statutory definition, § 46-713(4)(a)

## ➤Why?

- Criteria for an overappropriated basin designation
  - Interstate agreement
  - Moratorium on surface water appropriations
  - Stays on well construction

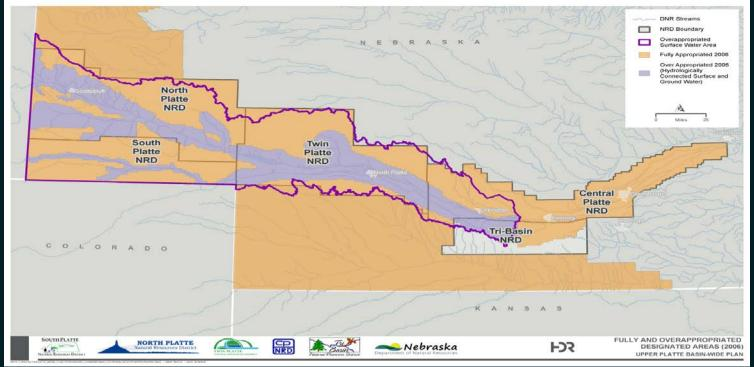
### ➤When?

Designated in September 2004

### >Where?

Above Kearney Canal diversion
 Nebraska

Surface Water Basin and Hydrologically Connected Groundwater





# Platte Overappropriated Area Basin-Wide Plan Statutory requirements, § 46-715(2)(a)

### ➤ What?

The plan shall include clear goals and objectives with a purpose of sustaining a balance between water uses and water supplies so that the economic viability, social and environmental health, safety, and welfare of the basin can be achieved and maintained for both the near term and the long term



### Statutory requirements, § 46-715(5)

- ➤How?
  - Use consultation and collaboration approach
    - Stakeholders representing specific interests
    - irrigation districts
    - reclamation districts
    - public power and irrigation districts
    - mutual irrigation companies
    - canal companies
    - and municipalities that rely on water from basin
  - Develop IMPs concurrently
  - Identify the difference between current and fully appropriated levels of development

Agreement by all parties OR by NeDNR/NRDs OR by Interrelated Water Review Board



## Platte Overappropriated Area Basin-Wide Plan Statutory requirements, § 46-715(5)

- ► How? continued...
  - Adopt an incremental approach
  - Technical analysis to evaluate progress toward meeting goals and objectives and determine if subsequent increment needed
  - Use consultative and collaborative process to develop second increment
    - Adopt no more than 10 years after previous increment
  - Repeat





**Current Basin-Wide Plan** 



## Platte Overappropriated Area Basin-Wide Plan Current Plan Development

- The current Basin-Wide Plan was the first to be developed in the State
- ≥1<sup>st</sup> Increment Planning Meetings:
  - Approximately a dozen meetings
  - About 35 stakeholders began the process; about 20 stakeholders remained 3 years later

#### 1st Increment Stakeholder Groups



- Public Power & Irrigation (7)
- Surface Water & Groundwater (9)
- Municipalities (11)
- Agriculture (2)
- Environmental & Wildlife(3)
- Financial (3)



## Platte Overappropriated Area Basin-Wide Plan Current Plan Development

- ➤ Did not achieve stakeholder agreement on the final plan
  - Plan was finalized by NeDNR and the Upper Platte NRDs

➤ Plan went into effect on September 11, 2009

#### Basin-Wide Plan for

Joint Integrated Water Resources Management of Overappropriated Portions of the Platte River Basin, Nebraska

#### PURPOSE AND SCOPE OF THIS BASIN WIDE PLAN

The purpose of this Basar-Varle Plan (Plan) is to meet the equirements of Neth. Beg. SBI, § 56.71 S(4) and for those purious of the Plant Kiver Haim quisteaum of the Netter House Discontinum of the Plant Haim Plant P

This Plan applies to the designated overapprepriated boart within the following natural resources districts CXIOS: Whe North Platte N 18D; the South Plante N 18D; the Way Plante N 18D; the Way Plante N 18D; the South Plante N 18D; the North Plante N 18D; the N 18D; the North Plante N 18D; the N 1

- North Platte NRD, June 17, 2009, at the North Platte NRD office.
   North Platte NRD, June 16, 2009, at Western Nebruska Communication.
- South Platte NRD, June 16, 2009, at Western Nebraska Community College.
- Twin Platte NRD, July 2, 2009, at the Heliday Inn Express in North Platte.
   Central Platte NRD, July 7, 2009, at the Holiday Inn Express in Lexington and July 8, 2009, at the Central Platte NRD offsee, and
  - Tri-Rasin NRD June 18, 2009, at the Board Room of Central Nebraska Public Power and Irrigation District

This Plan will be adopted, implemented, and revised as necessary by the Platte River Basin NRDs and the DNR through the authorities granted by Nebraska Revised Statutes

#### IL. GOALS AND OBJECTIVES OF THE PLAN

- Charle
- I Incrementally achieve and sustain a fully appropriated condition
- Prevent reductions in the flow of a river or stream that would cause noncompliance with an interestate compact or decree or other formal state contract or agreement.
   Keen the Plan current.
- 4 Wirk, emperatively to identify and invastigate dispatce between ground water users and surface water appropriators and, if determined appropriate, implement management solutions to address such users.

Neptember 11, 2009 1 of 12



## Platte Overappropriated Area Basin-Wide Plan Current Plan Goals

- ➤ Goals of the Plan
  - 1. Incrementally achieve and sustain a fully appropriated condition
  - 2. Prevent reductions in the flow of a river or stream that would cause noncompliance with an interstate compact or decree or other formal state contract or agreement
  - 3. Keep the Plan current
  - 4. Work cooperatively to identify and investigate disputes between ground water users and surface water appropriators and, if determined appropriate, implement management solutions to address such issues



#### ➤ Goal 1 Objectives:

- Offset post-1997 depletions
- Fund the plan
- Define the difference between the current and fully appropriated levels of development
- Evaluate progress toward plan goals
- Adopt and implement Individual Integrated Management Plans

#### ➤ Goal 2 Objectives:

Prevent noncompliance with the Platte River Recovery Implementation Program

#### ➤ Goal 3 Objectives:

Meet annually to review implementation progress of BWP and IMPs

#### ➤ Goal 4 Objectives:

Identify, Investigate and Address disputes

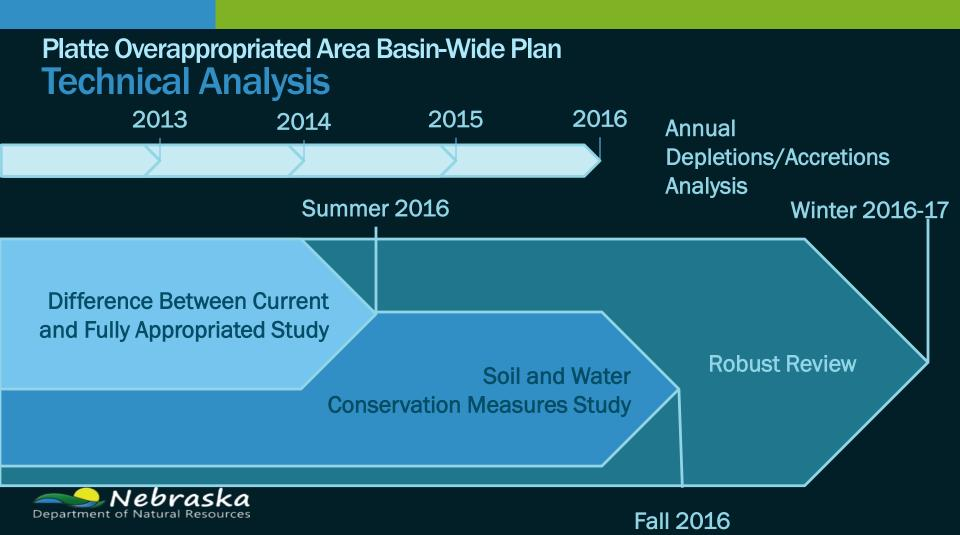


#### **Status**



- ✓ Annual Meetings
- ✓ Technical analysis to assess progress towards goals





### Summary: What has been done?

- >A plan was developed
- The plan is being implemented
  - Annual reporting
  - Annual analysis of reported activities
  - Annual public meetings
  - Ongoing technical analysis
- ➤ Details on meetings and technical reports can be found at: http://dnr.ne.gov/iwm/upper-platte







## Basin-wide plans complement IMPs

PRAMEWORK DATA EXCHANGE GUIDELINES CENTRAL LOCATION DATA COLLECTION GUIDELINES CONSISTENCY CROSS-BOUNDARY TRANSFERS COMPONENTS CONSISTENCY CROSS-BOUNDARY TRANSFERS COMMUNICATION



# Basin-wide plans are similar to but different from IMPs

#### **Basin-Wide Plan**

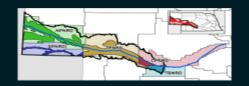
- ➤ All basin NRDs & NeDNR
- ➤ Goals & objectives
  - Focused on regional, cross-boundary issues and opportunities
  - Consistency and Collaboration among basin NRDs
  - A broad framework

#### **Integrated Management Plan**

- > 1 NRD & NeDNR
- ➤ Goals, objectives, & controls
  - Specific to one NRD
  - Tailored to local issues and opportunities
  - Specific targets and actions that each NRD will use to meet the goals of the Basin-Wide Plan as well as individual Integrated Management Plan goals



## Platte Overappropriated Area Basin-Wide Plan Existing Plan Example



#### **Basin-Wide Plan**

States that the NRDs and NeDNR will establish uniform methods for calculating depletions and offsets and for conducting water banking

(BWP page 4; section III.A.5)

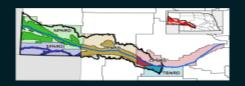
#### **IMPs** within the Basin

Further defines that the methodology will be consistent with other NRDs and lists specific considerations when such calculations are necessary

(TPNRD IMP pages 4 and 7; Chapter 5 paragraphs II.B.2 and II.C.3.(c)(1)(iii) and (iv))



## Platte Overappropriated Area Basin-Wide Plan Existing Plan Example



#### **Basin-Wide Plan**

- Identify projects to enhance water supply
  - Pursue on a basin-wide level when water shortages in one NRD affect others in the basin

(BWP page 3; III.A.3)

#### IMPs within the Basin

- Develop projects
  - Sets goals and principles for the projects
  - Process to implement projects
  - Example projects:
    - Transfer SW appropriations to instream use
    - Transfer SW appropriations or apply for new GW recharge
    - Contractual agreements between water users
    - Conjunctive management with SW projects
    - Oliver and Elm Creek Reservoirs

(TPNRD IMP page 15; II.A.3 Other Programs)



## Basin-wide plans complement IMPs

PRAMEWORK DATA EXCHANGE GUIDELINES CENTRAL LOCATION DATA COLLECTION GUIDELINES CONSISTENCY CROSS-BOUNDARY TRANSFERS COMPONENTS CONSISTENCY CROSS-BOUNDARY TRANSFERS COMMUNICATION



## **SUMMARY & DISCUSSION**

#### **Statutory Authority**

(How did we get here?)

#### **Current Basin-Wide Plan**

(What has been done?)

Basin-Wide Plan & IMPs





WATER TODAY. WATER TOMORROW.

Providing the sound science and support for managing Nebraska's most precious resource.

### **THANK YOU**

Jennifer J. Schellpeper, IWM Division Head, NeDNR

Nebraska Department of Natural Resources

402-471-2363

dnr.nebraska.gov



# C PROCESS PLAN

#### **ROLES AND EXPECTATIONS**

- Single Planning Group (SPG)
  - Subcommittees as needed
- Resource Agencies
  - Department of Natural Resources
  - Natural Resource Districts
- Public

#### **Public Participation**

- Meetings Open to the Public
- Public Meeting
- Public Hearing

#### **PUBLIC NOTIFICATIONS**

NRD/NDNR	Media Outlet
North Platte NRD	Scottsbluff Star Herald
Twin Platte NRD	North Platte Telegraph
South Platte NRD	Sidney Sun-Telegraph
Tri-Basin NRD	Kearney Hub
Central Platte NRD	The Grand Island Independent

#### SINGLE PLANNING GROUP

- Participation
  - Must be present
  - No provision for virtual participation
  - Alternates must be fully briefed
- Meetings
  - Every other month
  - 3<sup>rd</sup> Wednesday
  - o 10:30-3:30
  - Lunch is on your own
  - North Platte

#### 2016

- o July 20
- o Sept 21
- o Nov 16

#### 2017

- o Jan 18
- o Mar 15
- o May 17
- o July 19
- o Sept 20
- o Nov 15

#### 2018

- o Jan 17
- o Mar 21
- o May 16
- o July 18

#### **PLANNING PROCESS**

#### **PROJECT SCHEDULE**





#### **ADMINISTRATION**

- Notebooks
  - Copies of all materials will be distributed at meetings
  - Alternates will be responsible for maintaining their own notebooks
- Web = Primary Resource
  - Resource Library
  - Agendas & Minutes will be posted 7 days prior to each meeting
  - o <a href="http://www.dnr.nebraska.gov/iwm/upbwp">http://www.dnr.nebraska.gov/iwm/upbwp</a> will be available soon
- Primary Contact: Katie Hatfield-Edstrom
  - katie.hatfieldedstrom@hdrinc.com
  - o (402) 399-1192

#### **DECISION-MAKING**

- Majority
  - More than half of the SPG
- Consensus
  - When all the participants give permission for the proposal to go ahead, consensus is reached.
- Safety-Net
  - DNR and NRDs will work to resolve and adopt;
     leaving elements of consensus in tact

#### Successful Consensus Requires:

- Facilitation
- Participants understand the process
- Participation
- Cooperation
- A safe place to talk about the decision at hand
- Ideas are heard and acknowledged.
- Decisions are documented
- The process is reviewed

# D. NEXT STEPS

#### **NEXT STEPS**

- July 20, 2016 Meeting
  - Basin-wide Plan Implementation during First Increment
    - Review of First Increment Goals and Objectives
    - Basin-wide activities
    - Individual NRD activities
    - DNR activities
- September 21, 2016 and November 16, 2016 Meetings
  - Goal Development

#### **PUBLIC COMMENT?**